

# Role of the SAVA RIVER BASIN COMMISSION in the WFD implementation

Dragan Zeljko
The Sava Commission Secretariat
Deputy Secretary for Integrated RBM and
water planning

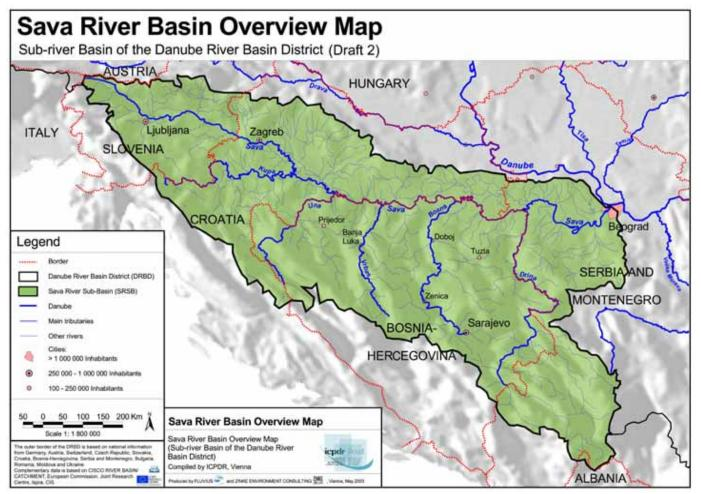


### Main characteristics of the Sava River Basin





### Main characteristics of the Sava River Basin (cont.)



Sava river length:

944,7 km\*

Mean discharge:

1564 m3/s\*\*

- \* 586 km navigable before 90-ies
- \*\* 1st Danube tributary (almost 25% of total discharge)



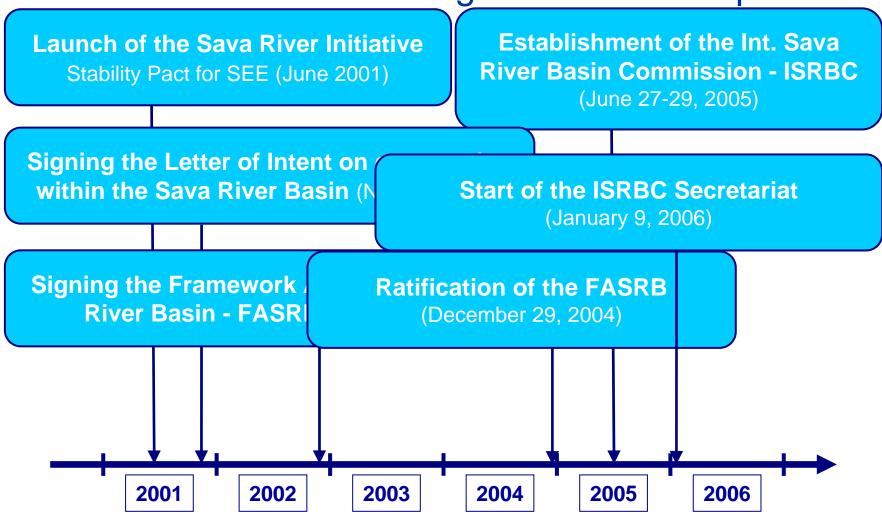
### Main characteristics of the Sava River Basin (cont.)

Sava River Basin	Area		
	Total Area	Country share	%
	97.713,2 km <sup>2</sup>		
Slovenia		11.734,8 km <sup>2</sup>	12,01
Croatia		25.373,5 km <sup>2</sup>	25,97
Bosnia and Herzegovina		38.349,10 km <sup>2</sup>	39,25
Serbia		15.147,0 km <sup>2</sup>	15,50
Montenegro		6.929,8 km <sup>2</sup>	7,09
Albania		179,0 km <sup>2</sup>	0,18

The Parties to the Framework Agreement on the Sava RB



### From an initiative to the agreement on cooperation





### The Parties to the Framework Agreement



#### The Parties to the FASRB

- Slovenia (EU member)
- Croatia (Candidate)
- B&H (non member)
- Serbia\* (non member)

<sup>\*</sup> The Agreement signed by Serbia and Montenegro



## The Framework agreement on the Sava RB (FASRB) new legal framework for regional cooperation and development

### **OBJECTIVES:**

- Establishment of an international regime of navigation on the Sava River and its navigable tributaries;
- Establishment of sustainable water management;
- Undertaking of measures to prevent or limit hazards, and reduce and eliminate adverse consequences



### International Sava River Basin Commission (ISRBC) Platform for the implementation of the FASRB

### **Coordination:**

- in preparation of a joint/integrated Sava RB Management Plan
- in establishment of an unified information system
- of activities on protection of the aquatic eco-system of the Sava RB

### **Proposition:**

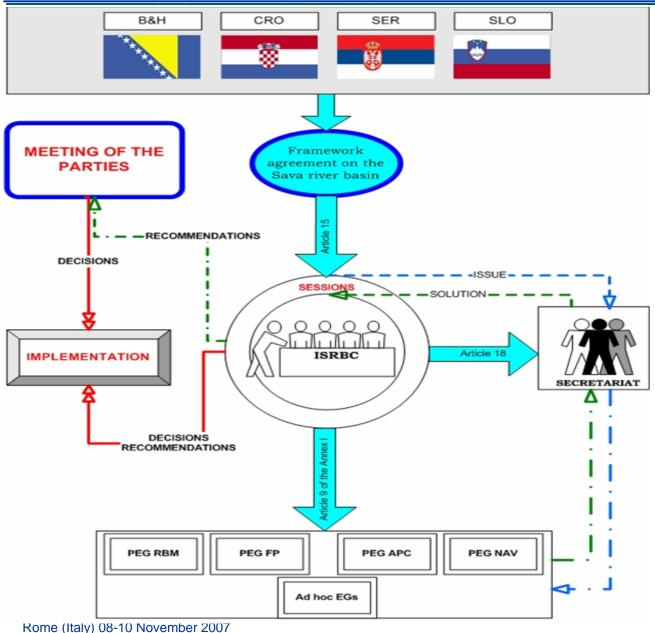
- of the Sava River Basin Management Plan
- of priority projects

**Decision making** in the field of navigation

**Recommendations** in the field of water management



#### **INTERNATIONAL SAVA RIVER BASIN COMMISSION**



## Decision making process of the Sava Commission



### **Context:**

- Required by the Framework Agreement
- In accordance with the Danube Action plan subbasin RBM plans

But still why Sava RBM plan when Danube RBM Plan & National plans in preparation?

- Finer scale when compared to Danube RBM Plan
   (Danube catchments > 4000 km2; Sava > 1000 km2)
- => Better understanding of transboundary issues on the Sava RB level

### **Preparatory activities**

- Late start of activities end of 2006 (1st meeting of the PEG RBM)
- Road map of the Sava RBM Plan prepared the1st step
  - The Road Map has to be seen as a "living" document that needs a regular update
  - Two main issues, namely the proposed deadlines, and the availability of human and financial resources on the national level to provide the outputs needed are indicated as the most critical factors in timely development of the Sava RBMP

### Other anticipated risks:

- Not clear share of administrative-institutional responsibilities regarding preparation of Sava RBM plan,
- Absence of political will to reach an agreement on organisation of work and clarification of responsibilities among Sava countries,
- Lack of needed external resources,
- Non-involvement of Montenegro in overall process,
- Possible under capacity of the Sava Commission Secretariat



### **Current status**

Sava river basin analysis in preparation

- Analysis includes water quality and water quantity issues
- Analysis being prepared by the country institutions coordinated by the Sava Commission
- Current activities in other basins (i.e. Tisza RB) provided a good guess for the Sava Analysis
- A certain number of anticipated obstacles not solved yet
- → Provisional deadline set to the end of FY07 postponed
- ⇒ Expected finish of the SRBA Report in 2008



### Requirements for preparation of the Sava RBMA Report and drafting the Sava RBM Plan afterwards:

- Additional engagement of the Sava countries' financial and human resources
- Involvement of Montenegro in overall process
- External financial resources needed for "ad hoc" consultants services for i.e.:
  - Hydrology,
  - Groundwater,
  - Droughts ...
- Approval of the Public Participation Plan



### International Sava River Basin Commission

Nova Ves 11

10 000 Zagreb

Croatia

Tel. +385 1 4886 960

Fax. +385 1 4886 986

E-mail: <a href="mailto:isrbc@savacommission.org">isrbc@savacommission.org</a>

Web: <u>www.savacommission.org</u>



### Thank you for your attention!