



MRCTI Global River Talks
Rome, Italy
October 23, 2017
International Summit of Great Rivers
Hon. Belinda Constant, Mayor of Gretna, LA

Presentation star





The Mississippi River:

Largest Agricultural Trade footprint

Largest Navigable system

Sustains most agriculturally productive zone



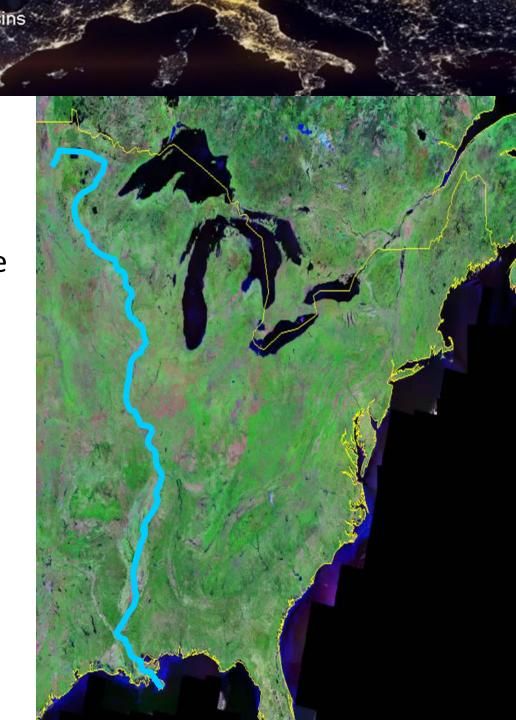
The Mississippi River:

\$500 billion in Annual Revenue 1.5 million US Jobs

Top 3 economies are

- -Manufacturing
- -Tourism
- -Agriculture

Largest USDA Critical Conservation Area in US



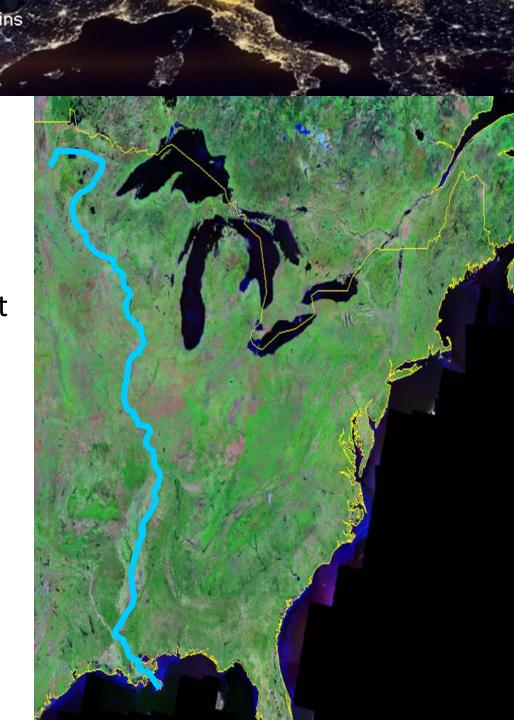
The Mississippi River:

40% of all US agricultural output

60% of US grain output

Makes possible Unites States' only trade surplus

Almost a half trillion dollars in gross municipal product



Mississippi River Cities & Towns Initiative:

80 Mayor-Lead Municipalities 5000 km of Waterway 10 States

1 River



Recent Climate Impacts:

Hurricane Katrina Hurricane Isaac 100, 200, 500-Year Floods 50-year Drought

\$200 billion in impacts since 2005

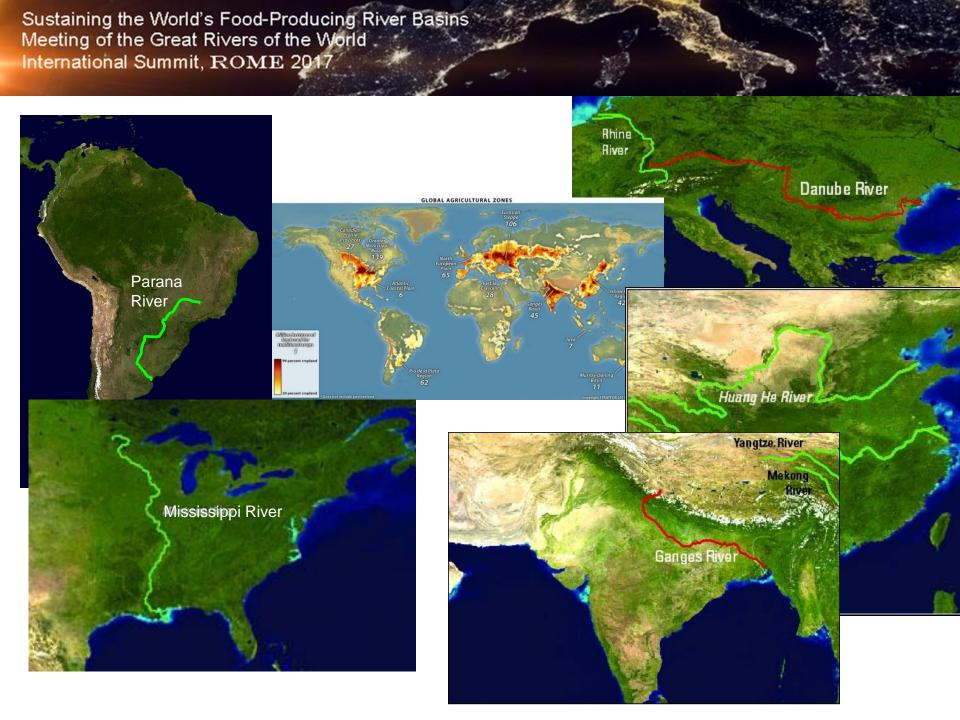
\$51 billion in impacts since 2011

\$10+ billion in impacts in 2016





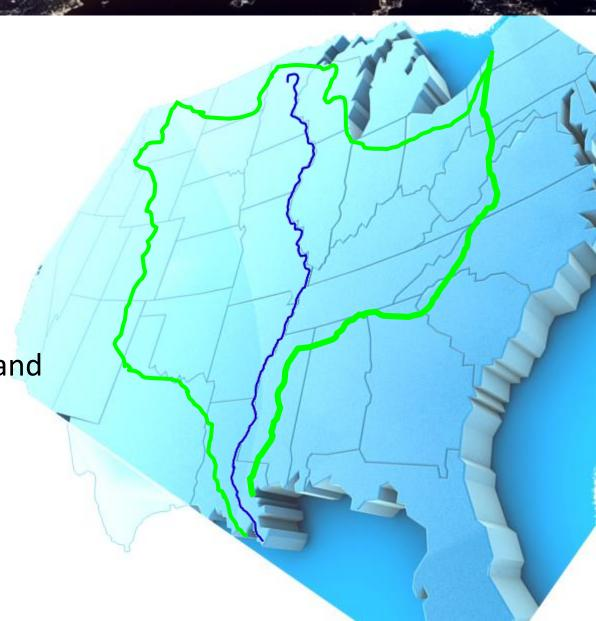




Mississippi River Basin:

31 states2 Canadian Provinces40% unused capacity

\$164 billion in ag exports and Domestic supply



















Proposal for COP 23 Agenda, Nov

Over 35% of world's traditional cropland is in river basins

World's river basins are being impacted by climate change

Healthy rivers equals a sustainable food supply

Healthy rivers equals access to fresh clean drinking water

Create a dedicated investment mechanism to sustain our food-producing river basins

America is a Partner in this work

Paris Pact on water and adaptation to climate change in the basins of rivers, lakes, and aquifers

International River Basin Agreement to mitigate climate risk by achieving food and water security









